### Value by Classification

, i i i i i i i i i i i i i i i i i i i	
CLASSIFICATION	ASSESSED VALUE
Vacant Land	000 700 000
Residential Commercial	303,726,660 87,124,150
Industrial	8,775,410
PUD	319,350
All Other Total Vacant Land	18,128,890
Total vacant Land	418,074,460
Residential	
Single Family Multi-Family	6,163,495,210 466,411,530
Condominiums	188,665,760
Mfg. Housing	1,442,350
Personal Property Total Residential	16,966,030
Total Residential	6,836,980,880
Commercial	0.000.000
Possessory Interests Merchandising	2,092,830 779,182,360
Lodging	84,426,480
Offices	474,286,560
Recreation	66,661,350
Special Purpose Warehouse/Storage	519,692,760 131,484,500
Multi-Use	281,740
Commercial Condominiums	33,762,030
Personal Property Total Commercial	<u>407,319,300</u> <b>2,499,189,910</b>
Total Commercial	2,499,109,910
Industrial	055 004 650
Contract/Service Manufacturing/Processing	255,031,650 42,184,840
Refining/Petroleum	174,970
Industrial Condominiums	44,842,960
Personal Property Total Industrial	11,230,650
	353,465,070
Agricultural	
Possessory Interests Irrigated Farm Land	3,360 227,250
Dry Farm Land	1,220,700
Méadow Land	237,880
Grazing Land	1,850,900
Forest Land Waste Land	80,630 140
All Other	2,122,140
Agricultural Improvements	21,549,810
Total Agricultural	27,292,810
Natural Resources	
Earth or Stone Products Natural Resources	93,200 14,490
Severed Mineral Interests	121,500
Personal Property	0
Total Natural Resources	229,190
State Assessed	00.044.700
Railroads Private Car Lines	30,244,700 1,415,100
Airlines	72,400
Telephone and Telegraph Companies	50,052,700
Mobile Telephone Companies	7,859,400
Telephone Reseller Companies Electric Companies	6,069,400 101,573,000
Rural Electric	46,048,200
Gas Transmission Pipeline Companies	10,891,400
Petrochemical Pipeline Companies Total State Assessed	<u>1,375,200</u> <b>255,601,500</b>
Total Taxable Property	10,390,833,820
Exempt Property	000 000 550
United States Government State of Colorado	289,228,550 40,463,240
Housing Authority	27,287,300
Douglas County	194,629,180
Political Subdivisions	626,788,140
Religious Worship Educational	180,267,210 17,770,980
Charitable	183,402,470
Personal Property	88,902,940
All Other	25 687 960

All Other

Total Exempt Property Grand Total 25,687,960

1,674,427,970

12,065,261,790

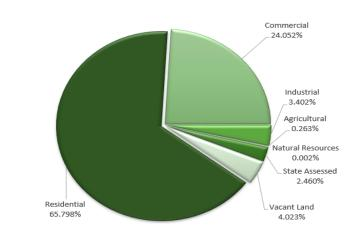
COUNTY	ASSD. VALUE	TAX RATE	REVENUE
General	10,390,833,820	1.0612	110,267,528
Reserve	10,390,833,820	0.3679	38,227,878
Road & Bridge	10,390,833,820	0.3791	39,391,651
Public Welfare	10,390,833,820	0.0409	4,249,851
Dev. Disabilities	10,390,833,820	0.0867	9,008,853
Safety/Mental Health	10,390,833,820	0.0416	4,322,587
Total County	10,390,833,820	1.9774	205,468,348
Law Enf. Authority	5,686,865,430	0.4500	25,590,894
SCHOOL DISTRICT			
General Fund	10,390,833,820	4.0730	423,218,660
Bond Fund	10,390,833,820	0.5204	54,073,899
Total School	10,390,833,820	4.5934	477,292,559
TOWNS			
Aurora	96,322,070	0.8407	809,779
Castle Rock	1,709,253,070	0.0920	1,572,513
Castle Pines	373,060,500	1.6500	6,155,498
Larkspur	14,302,510	1.5000	214,538
Littleton	27,429,750	0.2000	54,860
Lone Tree	1,052,621,420	0.0000	0
Parker	1,431,464,370	0.2602	3,724,670

#### Tax Increment Financing (TIF) Districts

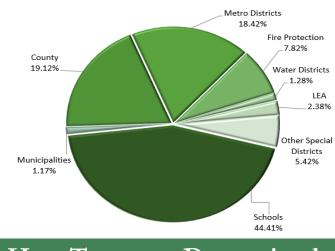
Tax Increment Financing (TIF) laws enable municipalities to form entities that collect property tax revenue based on valuation increases from new investments within a designated area (TIF district). Once a TIF district is established, property tax revenue attributed to new assessed value within the district accrues to the entity rather than the traditional taxing authorities. The figures below are the tax dollars for each authority that will be diverted to the TIF districts in Douglas County for 2023 taxes (payable in 2024).

	Castle Rock DDA	Cottonwood Comm.	I Parker Central Area	Parker Road	Castle Meadows URP
Douglas County Government	505,132	514,870	686,322	204,611	37,014
Douglas County Schools - Gen-	1,040,458	1,060,516	1,413,668	421,452	76,241
Douglas County Schools - Bond	132,937	135,500	180,622	53,848	9,741
Town of Castle Rock	23,502	0	0	0	1,722
Town of Parker	0	67,750	90,311	26,924	0
Douglas County Public Library	89,740	91,470	121,930	36,351	6,576
Castle Rock DDA	76,636	0	0	0	0
Cottonwood Metro	0	65,271	0	0	0
Cottonwood Water and Sanitation	0	138,797	0	0	0
S. Metro Fire Rescue & Protec-	0	240,849	321,052	95,714	0
Parker Water & Sanitation District	0	0	170,412	57,117	0
Cherry Creek Basin Water Quality	0	11,066	14,751	4,398	0
Urban Drainage & Flood Control	0	23,434	31,237	9,313	0
Urban Drainage & Flood South	0	2,604	3,471	1,035	0
Cedar Hill Cemetery	2,657	0	0	0	195
Pine Bluffs Metro District	0	0	26,892	0	0
Millers Landing Business Imp	0	0	0	0	112,312

## **Taxable Value Distribution**



### Tax Dollar Distribution



## How Taxes are Determined

The Assessor is responsible for discovering, listing, classifying and valuing all real and business personal property in the County. All property is subject to taxation except that which is exempt by law.

Individual taxes are determined by mill levies (tax rates) set after annual public budget hearings held by school boards, county commissioners, city councils and special district directors. These taxing authorities determine what their budget needs are and then divide by the total assessed value of the district to arrive at a mill levy. For example, if the new budget is \$50,000 and the assessed value is \$5,000,000, the mill levy would be \$10 per thousand dollars of assessed value or 10 mills.

Individual property taxes are calculated by multiplying the assessed value by the total mill levy for that tax area. For example, if your property assessment is \$22,380 and your tax area has a levy of \$90 per thousand dollars of assessed value (90 mills), your tax bill would be \$2,014.20.


#### ASSESSED VALUE X MILL LEVY = TAXES

The 2023 taxes are levied January 1, 2024. Taxes may be paid to the Treasurer's Office in two equal payments: the first is due by the last working day in February and the second is due by June 15, 2024. If the tax is paid in full, it is due by April 30, 2024.



# 2023 Abstract of

Assessment and Summary of Tax Levies



Douglas County Office of the Assessor 301 Wilcox Street Castle Rock, CO 80104

Y lv lærxuz hev læh#dæ# z z z lgrxjødvlfr lxv2dvvhvvru

## 2023 Tax Rates and Revenues

BUSINESS IMPROVEMENT	Assessed Value	<u>Tax Rate</u>	<u>Revenue</u>
one Tree B.I.D.	16,966,970	1.75	296,922
Aillers Landing B.I.D.	2,282,980	6	136,979
Park Meadows B.I.D.	2,202,300	0	100,070
Chambers Commercial Center Bus Improv Dist	\$2,948,370	0	(
Downtown Parker Business Improvement District	\$2,948,370 14,219,460	0.8	113,756
	14,210,400	0.0	110,700
FIRE PROTECTION DISTRICT			
Castle Rock Fire Protection	142,172,240	1.13	1,606,546
Franktown Fire Protection	328,351,910	1.3	4,268,575
lackson-105 Fire Protection	81,495,220	1.211	986,907
arkspur Fire Protection	239,240,730	1.9002	4,546,052
Jountain Communities F.P.D.	8,923,020	0.8582	76,577
North Fork Fire Protection	3,573,260	1.2896	46,081
South Metro Fire Rescue F.P.D.			
	7,429,548,070	0.925	68,723,320
Vest Douglas County Fire Protection Vest Metro Fire Protection	92,073,980 223,123,910	0.835 1.3401	768,817 2,990,083
	220,120,010	1.0401	2,330,000
AcArthur Ranch Metro Rec	11,222,290	0.3053	34,262
South Suburban Park & Rec	1,064,132,330	0.832	8,853,581
JRBAN DRAIN & FLOOD CONTROL	.,,,,,		2,230,001
Jrban Drainage & Fld Ctrl	7,821,584,340	0.09	7,039,426
Jrban Drainage & Fld S Plt	7,821,584,340	0.01	782,158
	1,021,007,040	0.01	102,100
JRBAN RENEWAL AUTHORITIES			
Citadel Station-Castle Meadows URP	2,282,980	0	(
Cottonwood Commercial URP	42,176,370	0	(
Parker Central Area URP	96,198,140	0	(
Parker Road URP	72,047,520	0	(
NATER DISTRICT			
Chatfield South Water	10,349,060	0.5	51,745
Southgate Water	1,118,415,670	0	. (
Southgate Water Bond Debt Svc	4,018,070	0	C
-			
	3,549,740	1.2279	43,587
NATER & SANITATION DISTRICT	10 -01 00-	1	100 1-1
Castleton Center W & S	12,581,680	1.5376	193,456
Centennial W& S	2,289,502,950	0	(
Cottonwood W & S	194,239,570	0.766	1,487,875
Cottonwood W & S Debt Svc	588,530	0.766	4509
Denver SE Sub W & S	354,682,340	0	(
Dominion W & S	70	0	(
nverness W & S	116,510,470	0.4	466,042
nverness W & S Debt Svc 1	2,845,690	0	C
nverness W & S Debt Svc 2	7,216,140	0	C
nverness W & S Dept Svc 3	6,759,720	0	C
ouviers W & S	3,564,870	2.0795	74,131
Northern Douglas County W & S	136,978,880	1.2806	1,754,152
Parker W & S	1,233,500,810	0.5901	7,278,889
Perry Park W & S	122,394,160	0.5614	687,121
Perry Park W & S (Water)	729,900	0	(
Roxborough W & S	252,868,260	0.5	1,264,34
Sedalia W & S	10,024,020	1.385	138,833
Silver Heights W & S	10,174,220	0	100,000
-			
Southwest Metro W & S	24,390,390	0	C
Thunderbird W & S	11,055,630	2.5653	283,610
NATER CONSERVANCY DISTRICT			
Grandview Est Rur Water Cns	16,077,080	0.109	17,524
Jpper South Platte Water Cns	18,738,590	0.0093	1,743
OTHER DISTRICTS			
Arapahoe Cty Water & WW PID	98,022,520	0.825	808,685
Castle Rock DDA	100,431,150	0.3	301,293
Cedar Hill Cemetery	2,286,885,960	0.0104	237,836
Cherry Creek Basin Water Quality	4,227,683,220	0.0425	1,796,766
DC Soil Conservation	10,129,888,610	0.0423	1,750,700
DC Woodmoor Mtn GID		0.7239	
	4,808,530		34,809
Douglas County Public Library	10,390,833,820	0.3513	36,502,999
E-470 Public Hwy Auth	1,334,394,950	0	(
Plum Valley Hts. Rox. Subdistrict	29,471,420	1.52	447,965
Regional Transportation District	6,407,825,800	0	(
regional manapolitation District			
	1,116,749,270	0.0428	477 968
Southgate Sanitation	1,116,749,270	0.0428	477,968
	1,116,749,270 8,036,660 495,490	0.0428 4.5 0	477,968 361,650 (

	METROPOLITAN DISTRICTS Airport Vista Metro District 1	Assessed Value 100	<u>Tax Rate</u>	Revenue	METROPOLITAN DISTRICTS	Assessed Value	Tax Rate	Revenue	METROPOLITAN DISTRICTS Piney Lake Trails Metro District 1	Assessed Value 2,358,400	<u>Tax Rate</u> 0	Revenue
	Airport Vista Metro District 1	80,860	1.6045	1.297	Founders Village Metro District	83,532,430	9.4563	7,899,077	Piney Lake Trails Metro District 1	2,358,400	0	0
	Antelope Heights Metro District	24,260,420	4.35	1,055,328	Foxhill Metro District 1 Foxhill Metro District 2	0 8,833,760	0 6.5193	0 575.900	Promenade at Castle Rock Metro District 1	7,143,950	5.9282	423,508
nue	Anthology West Metro District 2	3,354,190	4.7678	159,921	Franktown Business Area Metro District	6,285,110	1.0026	63,014	Promenade at Castle Rock Metro District 2	0	0	0
96,922	Anthology West Metro District 2 Debt Service	13,627,980	0	0	Heritage Hills Metro District	69,835,070	3.3097	2,311,331	Promenade at Castle Rock Metro District 3	68,901,860	5.2401	3,610,526
36,979	Anthology West Metro District 3	2,150	4.7678	103	Hess Ranch Metro District 4	20,968,920	8.2911	1,738,554	Rampart Range Metro District 1	40	0	0
0	Anthology West Metro District 4 Anthology West Metro District 4 Debt Service	13,736,480 0	4.7678 0	654,928 0	Hess Ranch Metro District 5	47,570	8.0749	3,841	Rampart Range Metro District 1 Debt Service Rampart Range Metro District 2	33,860 32,639,190	0 5	1,631,960
0	Anthology West Metro District 4 Debt Service	5,603,640	4.7678	267,170	Hess Ranch Metro District 6	690	1.0986	8	Rampart Range Metro District 2	21,600	0	1,031,900
13,756	Anthology West Metro District 6	250	4.7070	207,170	Hess Ranch Metro District 7	0	1 5	0	Rampart Range Metro District 4	13,757,010	0.9834	135,287
	Anthology West Metro District 6 Debt Service	0	0	0	Hess Ranch Metro District 8 Hidden Pointe Metro District	0 17,760,140	5 0.45	0 79,921	Rampart Range Metro District 5	32,000	0	0
06,546	Bear Ridge Metro District	764,040	0	0	High Prairie Farms Metro District	85,465,100	1.2	1,025,581	Rampart Range Metro District 6	9,162,420	5.7246	524,511
68,575 86.007	Belford North Metro District	891,370	8.0035	71,340	Highfield Metro District	54,370,460	1.5	815,557	Rampart Range Metro District 7	304,195,750	5	15,209,788
86,907 46,052	Belford South Metro District	5,883,480	8.0035	470,884	Highlands Ranch Metro District	2,257,934,230	1.011	22,827,715	Rampart Range Metro District 8	2,778,840	6.0949	169,367
40,052 76,577	Bella Mesa Metro District	7,252,430	7.7668	563,283	Hillside at Castle Rock Metro District	1,635,070	7.1283	116,553	Rampart Range Metro District 9 Range Metro District 1	10 158,580	0 1.5	0 2,379
46,081	Canterberry Crossing Metro District Canterberry Crossing Metro District II	48,313,770 35,738,480	1.55 2.36	748,864 843,428	Hilltop Metro District	2,043,460	7.5882	155,062	Range Metro District 2	158,580	1.5	2,379
23,320	Canyons Metro District 1	40	2.00	040,420	Horse Creek Metro District	20,812,060	2.7593	574,267	Range Metro District 3	158,580	1.5	2,379
23,320 68,817	Canyons Metro District 10	40	0	0	Horseshoe Ridge Metro District 1 Horseshoe Ridge Metro District 2	0 16,102,580	0 4.0352	0 649.771	Ravenna Metro District	36,032,480	6.3	2,270,046
90,083	Canyons Metro District 11	40	0	0	Horseshoe Ridge Metro District 2	545,670	4.0352	19,098	Reata North Metro District	53,002,460	1.271	673,661
00,000	Canyons Metro District 2	1,296,620	7.1732	93,009	Hunting Hill Metro District	9,823,170	6.2176	610,765	Reata Ridge Village Metro District 1	5,362,040	5.3946	289,260
	Canyons Metro District 3	4,701,630	5.6908	267,560	Inspiration Metro District	96,273,980	4.1252	3,971,495	Reata Ridge Village Metro District 2	2,865,820	5.2578	150,679
34,262	Canyons Metro District 3 Debt Service Canyons Metro District 4	0 32,680	4.7424 6.9	0 2,255	Inverness Metro Improvement District	116,510,470	0.4	466,042	Reata South Metro District Regency Metro District	34,483,760 9,409,480	6.2412 4.2266	2,152,201 397,701
53,581	Canyons Metro District 5	72,498,860	4.9553	3,592,536	Inverness Metro Improvement District Debt Svc	2,845,690	0	0	Remuda Ranch Metro District	5,910,360	5.3275	314,875
	Canyons Metro District 6	72,498,850	1.3294	963,800	Inverness Metro Improvement District Debt Svc 2	13,975,760	0	0	Robinson Ranch Metro District	4,897,220	3.1	151,813
	Canyons Metro District 7	72,498,850	0.6064	439,633	Jordan Crossing Metro District Kime Ranch Metro District	4,466,710 19,340	4.167 7.0962	186,127 1,372	Rock Canyon Metro District	2,296,800	7.6058	174,690
39,426	Canyons Metro District 8	40	0	0	Kings Point South Metro District 1	680	7.0302	51	RockingHorse Metro District 1	0	0	0
82,158	Canyons Metro District 9	40	0	0	Kings Point South Metro District 2	19,530	0	0	Roxborough Village Metro District	107,954,410	1.2105	1,306,788
02,100	Carousel Farms Metro District	4,853,930	5.5244	268,150	Kings Point South Metro District 3	1,130	0	0	Salisbury Heights Metro District	6,113,540	3.5203	215,215
	Castle Oaks Metro District Castle Oaks Metro District 2	41,784,370 0	3.9 0	1,629,590	Lanterns Metro District 1	23,412,510	8.3556	1,956,256	Scott Gulch Metro District Sierra Ridge Metro District 1	31,030 100	0	0
0	Castle Oaks Metro District 2	50,578,440	3.6	1,820,824	Lanterns Metro District 2	9,628,040	7.8914	759,787	Sierra Ridge Metro District 1	51,897,900	4.3977	2,282,314
0	Castle Pines Comm Metro District 3	7,871,600	2.4765	194,940	Lanterns Metro District 3	3,999,840	1.1433	45,730	Solitude Metro District	10,420,190	5	521,010
0	Castle Pines Comm Metro District 4	9,390,110	2.9894	280,708	Lanterns Metro District 4 Lanterns Metro District 5	19,435,660 17,594,530	0.1 0.1	19,436 17,595	South Meridian Metro District	18,550,220	1.8048	334,795
0	Castle Pines Comm Metro District 4 Debt Svc	0	1.95	0	Lincoln Creek Metro District	10,893,600	3.2179	350,545	South Meridian Metro District Debt Service	23,991,130	0.5309	127,369
51,745	Castle Pines Metro District	243,452,230	3.3834	8,236,963	Lincoln Creek Metro District Debt Service	0	0	0	South Meridian Metro District Debt Service 2	13,776,210	0	0
0	Castle Pines North Metro District	276,365,860	0.3522	973,360	Lincoln Meadows Metro District	15,590,260	5	779,513	South Meridian Metro District Debt Service 3 South Santa Fe Metro District 1	7,433,850 80	0.5534 0	41,139
0	Castle Pines Town Center Metro District 1 Castle Pines Town Center Metro District 2	0 680	0 4.5	0 30	Lincoln Meadows Metro District Debt Service	9,100	0	0	South Santa Fe Metro District 1	544,120	0	0
°,	Castle Pines Town Center Metro District 2	910	4.5	41	Lincoln Station Metro District	52,914,290	2.311	1,222,849	Southeast Public Improv Metro District	1,017,109,220	0.1865	1,896,908
43,587	Castleview Metro District 1	21,870	7.9961	1,749	Lincoln Station Metro District Debt Service	6,843,470	1.531	104,774	Sterling Ranch Colorado Metro Dist 4 Subdistrict-A	7,290	8.9944	655
	Castleview Metro District 2	4,609,890	7.073	326,057	Maher Ranch Metro District 4 Meadowlark Metro District	50,045,780 10,636,880	2.7872 8.2249	1,394,876 874,874	Sterling Ranch Colorado Metro Dist 4 Subdistrict-B	0	8.9944	0
93,456	Castlewood Ranch Metro District	57,505,490	2.9805	1,713,951	Meadows Metro District 1	75,599,280	3.5	2,645,975	•	°,		-
0	Chambers Highpoint Metro District 1	505,310	5.9557	30,095	Meadows Metro District 2	53,747,850	3.5	1,881,175	Sterling Ranch Colorado Metro Dist 4 Subdistrict-C	0	8.9944	0
87,875 4509	Chambers Highpoint Metro District 2	774,860	6.1971	48,019	Meadows Metro District 3	50,502,370	3.5	1,767,583	Sterling Ranch Colorado Metro Dist 4 Subdistrict-D	0	8.9944	0
4309	Cherokee Ridge Estates Metro	6,150,240	5	307,512	Meadows Metro District 4	2,090	3.5	73	Sterling Ranch Colorado Metro Dist 7 Subdistrict-A	480,690	0.9809	4,715
ů 0	Cherry Creek South Metro District 1 Cherry Creek South Metro District 10	67,902,970 11,080	0.1361 0	92,416 0	Meadows Metro District 4 Debt Service	7,571,190	3.5	264,992	Sterling Ranch Colorado Metro Dist 7 Subdistrict-B	2,915,300	3.6588	106,665
66,042	Cherry Creek South Metro District 11	9,840	2.0788	204	Meadows Metro District 5	49,432,490	3.5	1,730,137	Sterling Ranch Colorado Metro Dist 7 Subdistrict-C	0	0	0
0	Cherry Creek S Metro District 11 Debt Service	58,750	0	0	Meadows Metro District 6 Meadows Metro District 7	88,239,120 66,993,650	3.5 3.5	3,088,369 2,344,778	Sterling Ranch Colorado Metro District 1	0	9.5436	0
0	Cherry Creek South Metro District 4	37,050	1.0492	389	Meridian Metro District - Consolidated	197,893,030	4.934	9,764,042	Sterling Ranch Colorado Metro District 2	45,374,980	9.5436	4,330,406
0	Cherry Creek South Metro District 5	19,650	6.9992	1,376	Meridian Metro District - Consolidated Debt Svc	110,100	2.2	2,423	Sterling Ranch Colorado Metro District 3	65,699,420	9.5436	6,270,090
74,131	Cherry Creek South Metro District 6	17,400	7.064	1,230	Meridian Metro District - Consolidated Debt Svc 2	1,338,750	2.2	29,452	Sterling Ranch Colorado Metro District 3 Debt Svc	1,126,790	5.9871	67,462
54,152	Cherry Creek South Metro District 7 Cherry Creek South Metro District 8	470 2,640	0	0	Meridian Metro District Debt Service	19,706,810	2.2	433,550	Sterling Ranch Colorado Metro District 4	2,590	0.5492	14
78,889	Cherry Creek South Metro District 9	2,040	0	0	Meridian Metro District Debt Service 2	12,860,330	2.234	287,300	Sterling Ranch Colorado Metro District 5	0	9.5436	0
87,121 0	Cielo Metro District	9,335,450	6.5774	614,030	Meridian Village Metro District 1	180	3.8279	7	Sterling Ranch Colorado Metro District 6	0	9.5436	0
64,341	Compark Business Campus Metro	86,205,570	4.3811	3,776,752	Meridian Village Metro District 1 Debt Service Meridian Village Metro District 2	4,392,300 117,405,050	0 3.8279	0 4,494,148	Sterling Ranch Colorado Metro District 7	5,213,550	0.5265	27,449
38,833	Compark Business Campus Metro Dist Debt Svc	6,254,590	2.2319	139,597	Meridian Village Metro District 2 Meridian Village Metro District 3	0	5.0279 0	4,494,140	Stone Canon Ranch Metro District Stone Creek Metro District	2,545,040 15,713,880	4.9452 4.4881	125,857 705,255
0	Compark Bus Campus Metro Dist Debt Svc 2	1,909,290	1.8686	35,677	Meridian Village Metro District 4	ů 0	0	0	Stonegate North Villages Metro Debt Service	194,520	2.4775	4,819
٥	Concord Metro District	80,222,330	0.6	481,334	Mirabelle Metro District 1	165,000	7.7956	12,863	Stonegate North Villages Metro District	62,248,390	4.7	2,925,674
0	Consolidated Bell Mountain Ranch Metro District	30,194,870	4.5591	1,376,614	Mirabelle Metro District 2	32,920,810	8.9664	2,951,811	Stonegate Village Metro District	128,816,960	2.361	3,041,368
83,610	Cottonwood Highlands Metro District 1	24,469,650	6.2079	1,519,051	Mirabelle Metro District 3	400	0	0	Tallman Gulch Metro District	8,501,420	5.8741	499,382
	Cottonwood Highlands Metro District 2 Cottonwood Metro District	3,239,870 114,873,400	2 0.83	64,798 953,449	Mirabelle Metro District 4	300	0	0	The Yard Metro District	2,189,790	0	0
17,524	Crowfoot Valley Ranch Metro District 1	6,110	7.2767	955,449 445	Neu Towne Metro District	18,335,880	4.6638	855,149	Timbers Metro District	17,369,170	3	521,075
1,743	Crowfoot Valley Ranch Metro District 2	32,401,310	8.1236	2,632,152	Newlin Crossing Metro District North Meridian Metro District Debt Service	2,924,770 187,040	0.5 0	14,624 0	Trails at Crowfoot Metro District 1 Trails at Crowfoot Metro District 2	10,399,750 13,304,840	8.9994 8.6924	935,916 1,156,511
	Crystal Crossing Metro District	14,608,450	5.7254	836,392	North Meridian Metro District Debt Service 2	36,900	0	0	Trails at Crowfoot Metro District 2	9,800,790	8.269	810,427
08,685	Crystal Valley Metro District 1	9,740	0	0	North Pine Vistas Metro District 1	3,540	0	0	Trails Metro District	6,145,530	6.197	380,838
01,293	Crystal Valley Metro District 2	131,504,420	0.55	723,275	North Pine Vistas Metro District 2	18,189,840	4.1097	747,548	Two Bridges Metro District	4,788,500	6.9251	331,609
37,836	Crystal Valley Metro District 2 Subdistrict	3,816,150	5.5707	212,586	North Pine Vistas Metro District 3	23,986,800	6.7323	1,614,864	Valley View Metro District 1	1,780	0	0
96,766	Dawson Trails Metro District 1	66,710	7.4044	4,939	Olde Town Metro District	5,013,870	3.1608	158,478	Valley View Metro District 2	10,040	0	0
0 34,809	Dawson Trails Metro District 2 Dawson Trails Metro District 3	4,840 38,680	7.4044 7.4044	358 2,864	Omnipark Metro District	64,925,550	0.6 6 3832	389,553	Valley View Metro District 3	550 2 702 110	0	0
34,809 02,999	Dawson Trails Metro District 3	5,210	7.4044	2,004	Overlook at Kings Point South Metro District Overlook Metro District	1,220 10,458,760	6.3832 5.4208	78 566,949	Village on the Green Metro District 1	3,793,110 1,581,430	4.9423 0.4721	187,467 7,466
02,999	Dawson Trails Metro District 5	6,390	7.4044	473	Park Meadows Metro District	460,629,680	5.4208 0.6387	2,942,042	Villages at Castle Rock Metro District 4 Villages at Castle Rock Metro District 6	1,581,430 57,894,600	0.4721 7.6986	7,466 4,457,074
47,965	Dawson Trails Metro District 6	61,220	7.4044	4,533	Parker Automotive Metro District	16,647,030	5.2068	866,777	Villages at Castle Rock Metro District 7 Debt Svc	38,353,830	7.0900 0	0
0	Dawson Trails Metro District 7	12,520	7.4044	927	Parker Homestead Metro District	19,912,180	3.7265	742,027	Villages at Castle Rock Metro District 9	11,720	9.4563	1,108
77 000	Devils Head Metro District	18,640	7	1,305	Perry Park Metro District	58,112,400	0.4233	245,990	Villas Metro District	6,424,690	7.6767	493,204
77,968	E-470 Potomac Metro District	10,239,390	0	0	Pine Bluffs Metro District	33,229,110	1.25	415,364	Westcreek Metro District 1	7,669,110	3.8148	292,562
61,650	Fields Metro District 1	14,380	0	0	Pinery Commercial Metro District 1	73,030	1	730	Westcreek Metro District 2	5,528,590	4.6587	257,561
0 35 138	Fields Metro District 2 Fields Metro District 3	14,380 14,380	0	0	Pinery Commercial Metro District 2	3,051,590	1 3.787	30,516 2,587,001	Westfield Metro District 1 Judgment Westfield Metro District 2 Judgment	14,460	1	145 169
35,138		14,380	U	U	Pinery West Metro District 2	68,336,440	3.101	2,587,901	พระอุณิติน พระแบบเวเนียน 2 มีนั้นยู่ที่ได้ไม่	16,890	I	109